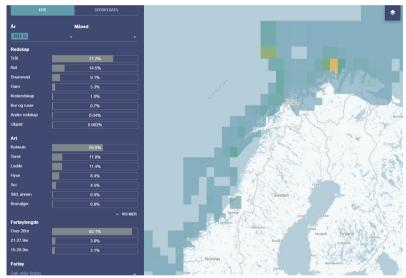





## Fishing operations view



View all areas where fishing operations that adheres to the current filters have

Brighter colors indicate more fishing operations in the area



Choosing an area shows the location of all fishing operations within the area

By selecting a fishing operation the track, based upon AIS and VMS, of the vessel during the fishing operation can be seen

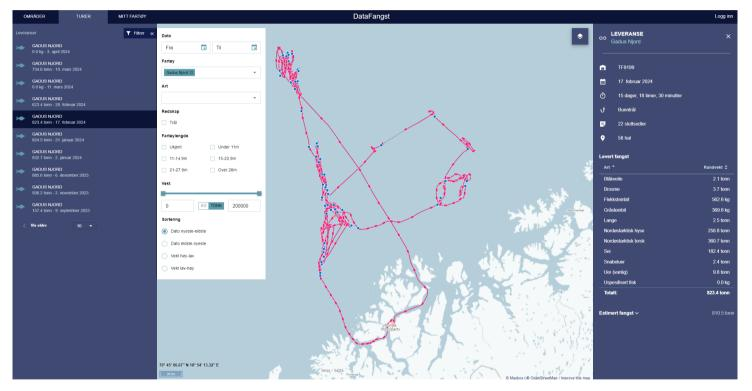


## **Trips view**

View all trips that adheres to specific filters.

Trips are defined by a vessels departure and port messages

For each trip information about all fishing operations and total catch can be seen



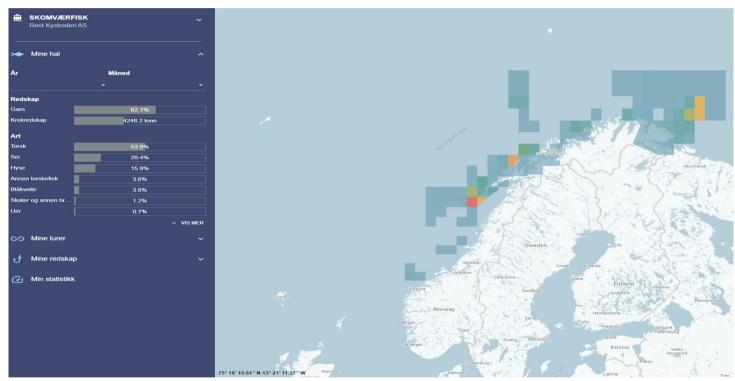


## My vessel view

Needs log in through Barentswatch

View all personal fishing operations and trips connected to my vessel

View all active tools in the ocean at any time



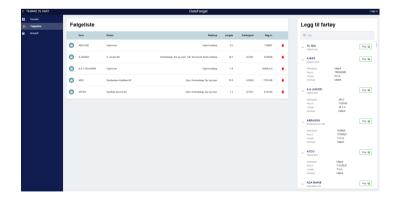


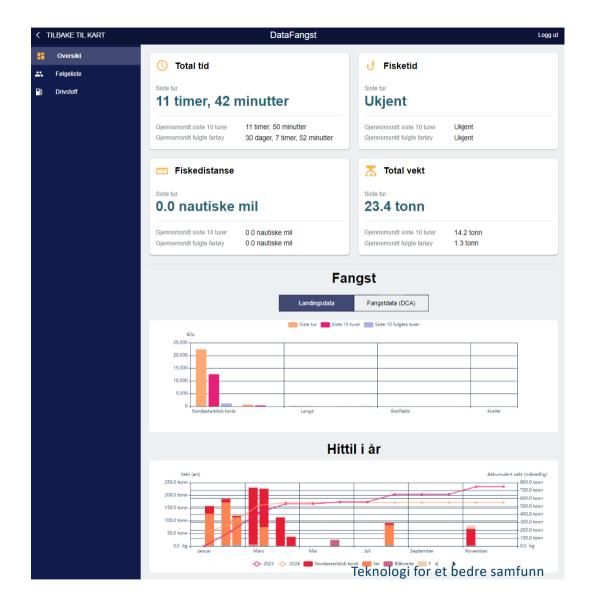
## Personal statistics view

Personal statistics related to your performance in previous fishing trips

Statistics cover total catch, specific species catch, time spent fishing and distance covered during fishing

Vessel owners can also register fuel usage for future analysis







Teknologi for et bedre samfunn